





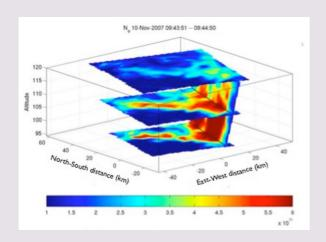


# Large-scale infrastructures

Eija Tanskanen, Mappi 2021 1/13

### **EISCAT and EISCAT\_3D**

- Upper and lower atmospheric composition, spatial variability and temporal dynamics.
- New Generation Large-Scale Incoherent Scatter Radar Facility E3D enables volumetric images e.g. from E-region.






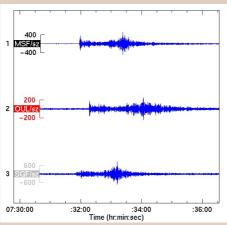
National EISCAT Co-ordination Meeting on Friday

Eija Tanskanen, Mappi 2021 2/13

# FIN-EPOS @FIRI

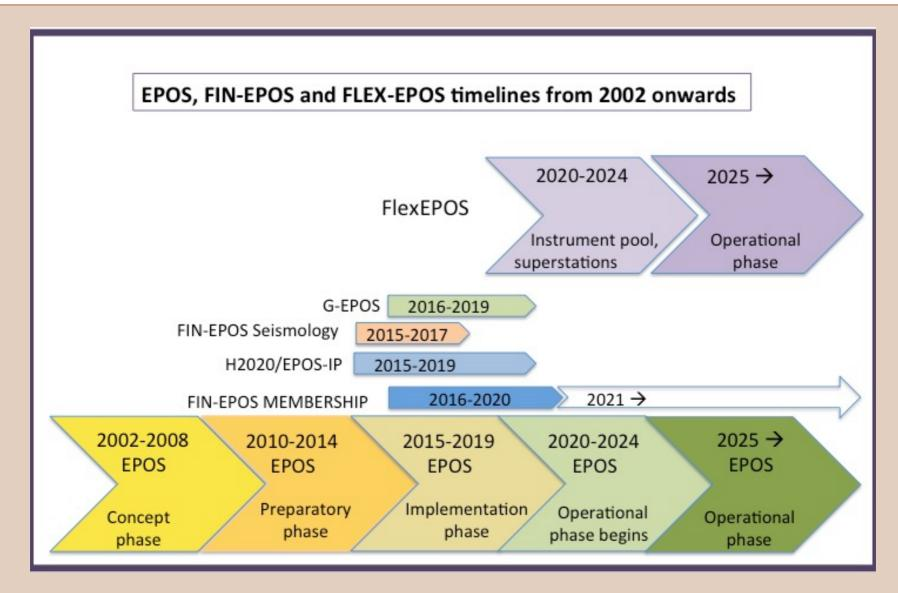
- Observatory-quality magnetic data
- Arctic seismic activity
- Long-term modulation of the Earth's magnetic field and geomagnetic activity
- Network expansion and extension





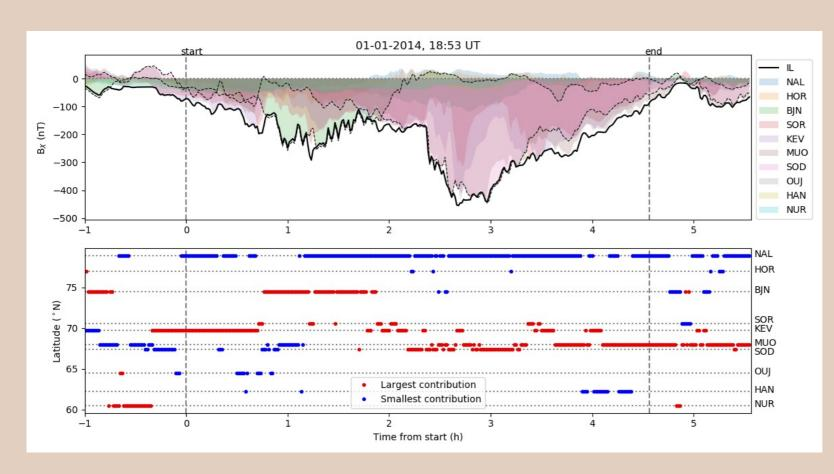


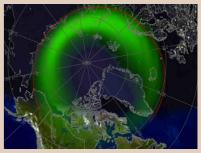
Eija Tanskanen, Mappi 2021 3/13



4/13

# Substorm peak intensity latitudinal variation

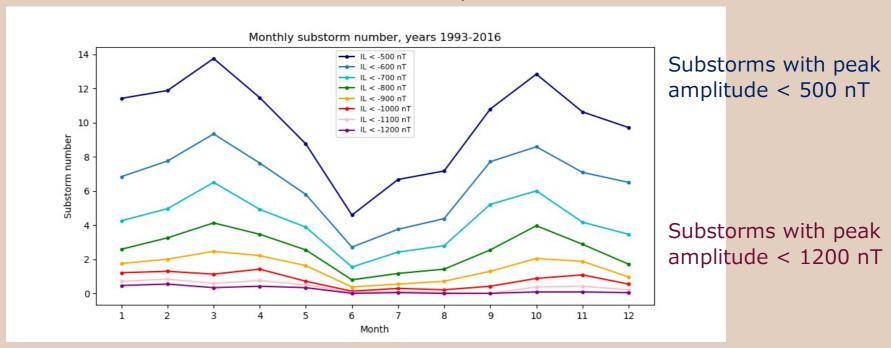




The peak amplitude during the first expansion in Bear Island and during the main expansion around Muonio & Sodankylä.

# Seasonal variation of substorm number in different activity levels

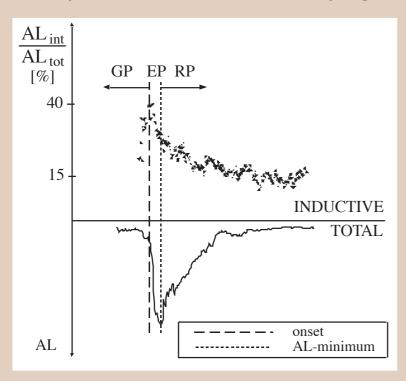
Seasonal variation of substorm number less pronounced for intense substorms.

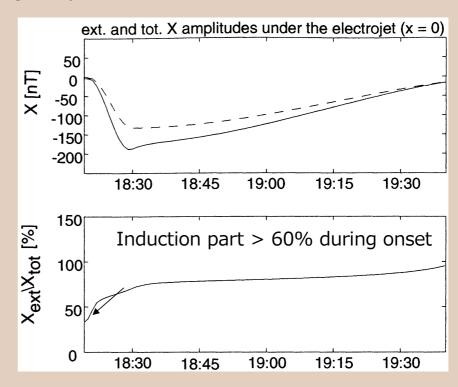


Eija Tanskanen, Mappi 2021 6/13

## Role of ground induction vs. external drivers

The typical internal field contribution is 40% during the rapid field variations (0.2 nT/s and 120 nT/10 min) e.g. during Pc5 pulsations or substorm onsets.

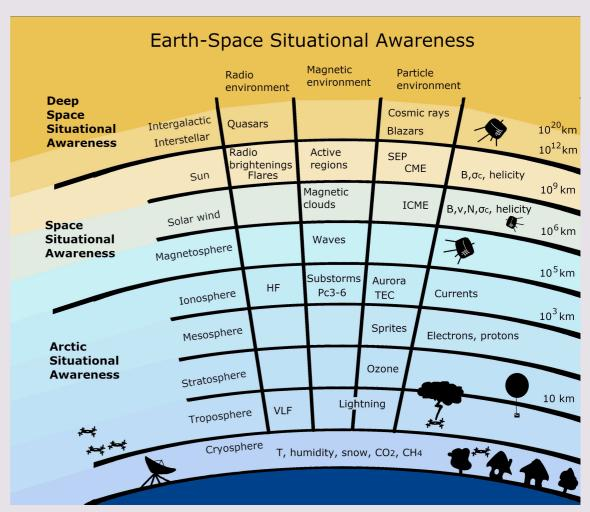




Eija Tanskanen, Mappi 2021 7/13

## Earth-Space Research Ecosystem (E2S)

- E2S consists of observations from Tähtelä and Metsähovi megasites.
- Include continuous observatoryquality data for over 100 years.
- Target is to improve situational awareness in near and deep space environments.
- Extension and expansion of data availability from KAIRA, pulsation magnetometers, allsky cameras and VLF sensing systems as well as drone fleet.



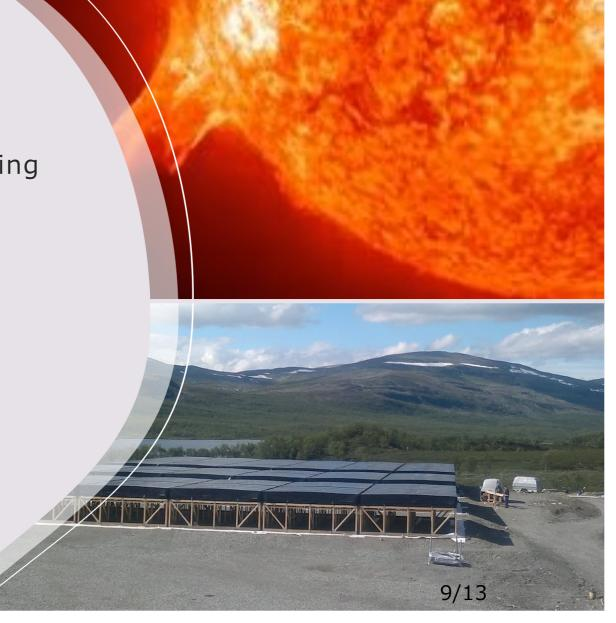
8/13

#### **KAIRA**

Kilpisjärvi Atmospheric Imaging

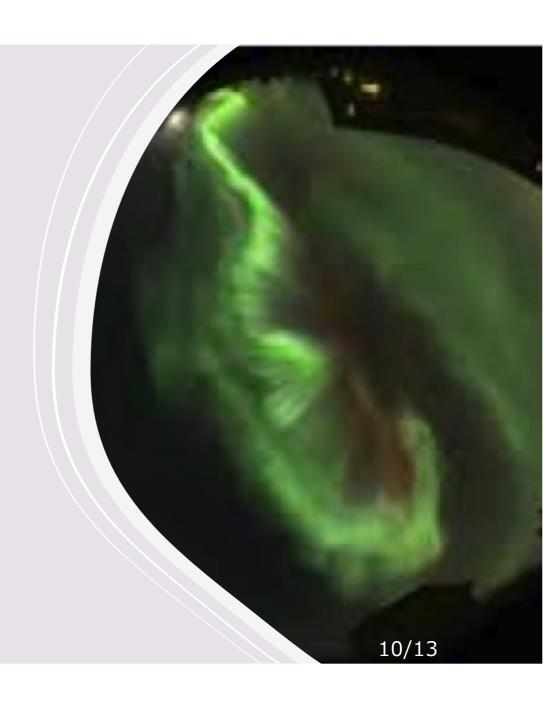
Receiver (20-80 MHz)

- Extension of measurements for another decade.
- Software development for algorithmically detecting solar flares.
- Visualization tools for quick-look purposes.



# All-sky camera network

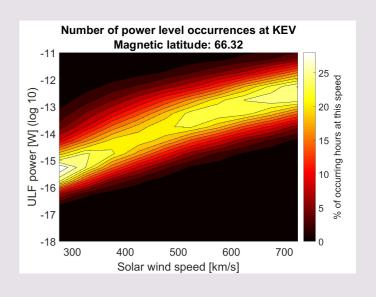
- Development of a compact autonomous all-sky camera in a collaboration with a recently launched spin-off
- Building of full-coverage network of all-sky cameras above Arctic circle
- Continuous monitoring capability (excl. summer)

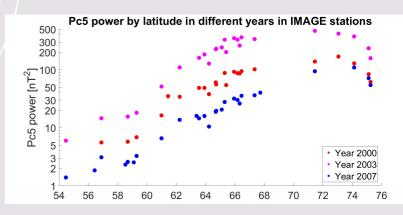


### **Magnetometers**

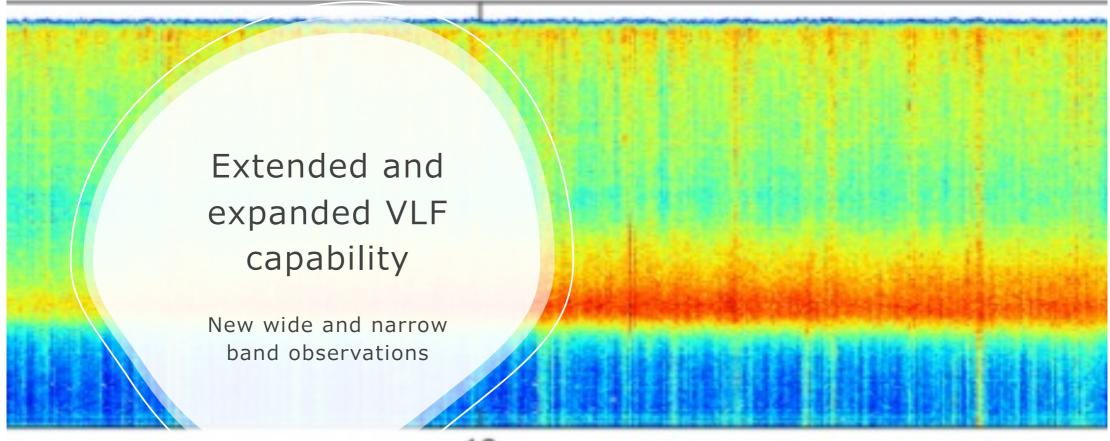
incl. pulsation magnetometers

- Development of automatic data handling routines
- Algorithmical detection of Pc4-6 pulsations with wavelet or AI methods
- Visualization of pulsation activity with browser-based tools





### KAN 25 December 2011 17:10-17:30 UT total power



Time (minutes after 17:10 UT)

#### **Drone fleet**

- New compact tracker for drones in SME collaboration.
- Improved near-surface situational awareness
- Drone fleet with different capabilities e.g. for mining, military applications, vertical sounding and education.



